


Cambridge International Examinations Cambridge International Advanced Subsidiary and Advanced Level

GEOGRAPHY

Paper 1 Core Geography INSERT 9696/11 May/June 2017

3 hours



READ THESE INSTRUCTIONS FIRST

This Insert contains the Figures and the Photograph referred to in the questions.

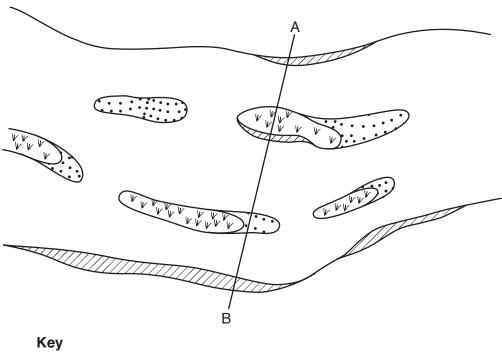
This document consists of 7 printed pages and 1 blank page.

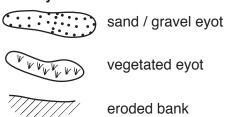


[Turn over

Fig. 1 for Question 1

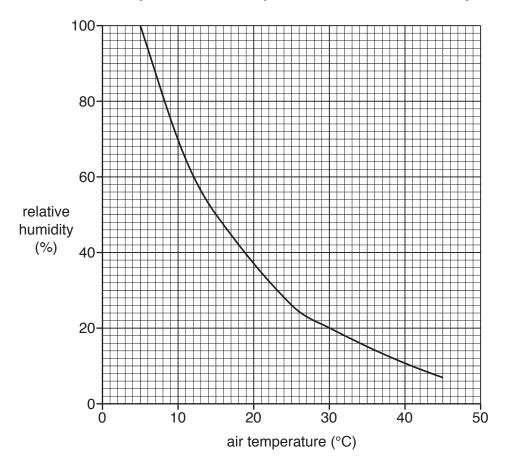
A type of river channel







3



The relationship between air temperature and relative humidity

Photograph A for Question 3

4

Some landform features



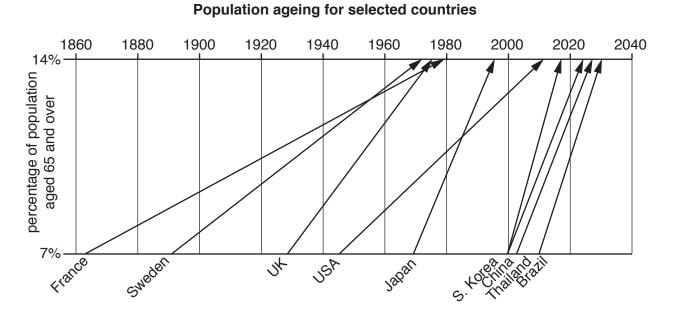
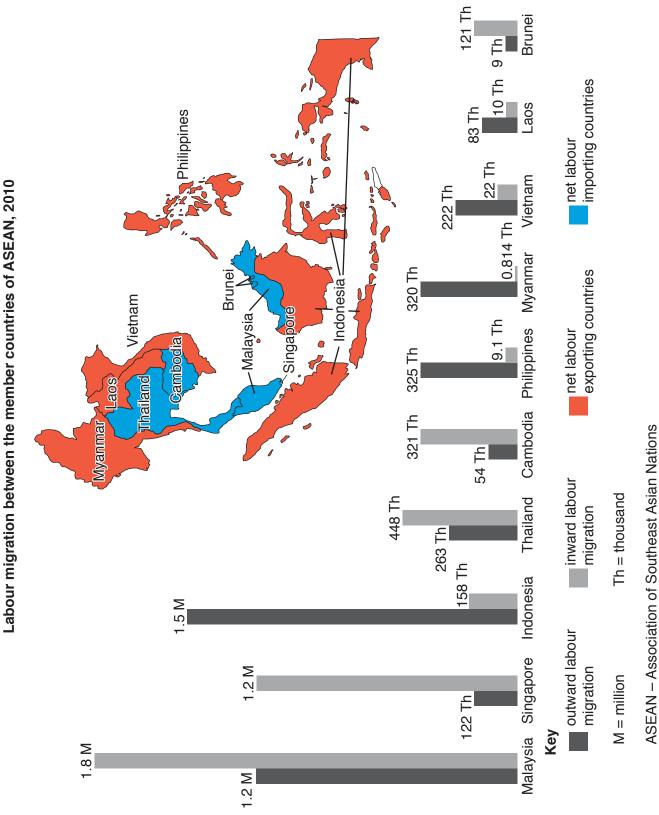


Fig. 3 for Question 4

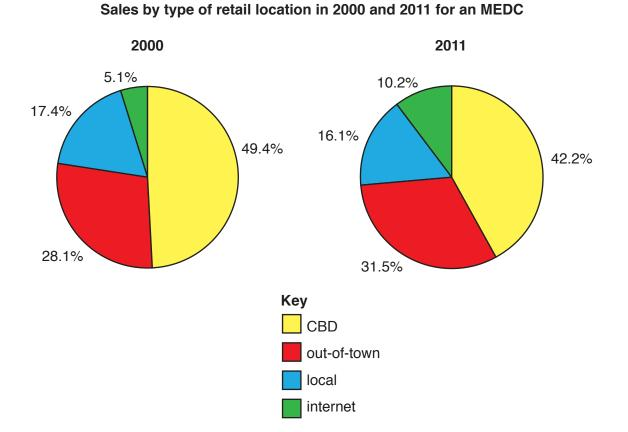
5

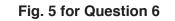
Time taken or required for percentage of population aged 65 and over to increase from 7% to 14%.



6







BLANK PAGE

Permission to reproduce items where third-party owned material protected by copyright is included has been sought and cleared where possible. Every reasonable effort has been made by the publisher (UCLES) to trace copyright holders, but if any items requiring clearance have unwittingly been included, the publisher will be pleased to make amends at the earliest possible opportunity.

To avoid the issue of disclosure of answer-related information to candidates, all copyright acknowledgements are reproduced online in the Cambridge International Examinations Copyright Acknowledgements Booklet. This is produced for each series of examinations and is freely available to download at www.cie.org.uk after the live examination series.

Cambridge International Examinations is part of the Cambridge Assessment Group. Cambridge Assessment is the brand name of University of Cambridge Local Examinations Syndicate (UCLES), which is itself a department of the University of Cambridge.

© UCLES 2017

9696/11/INSERT/M/J/17